

Deschutes River




HISTORY Discovery

Discover

ature

CAMPGROUND



Deschutes River State Recreation Area

15 miles E of The Dalles 89600 Biggs-Rufus Hwy, Wasco, OR 97065 541-739-2322, ext. 0

> Latitude: 45.634315 N Longitude: -120.908132 W

Reserve early! Reserve campsites and group sites two days to nine months in advance by calling Reservations Northwest (1-800-452-5687). Campsites are also reservable online at www.oregonstateparks.org.

Deschutes River State Recreation Area's campground and boating facilities are located near the confluence of the Deschutes and Columbia rivers in the east end of the Columbia Gorge. The park offers hiking, biking, and angling on the river as well as equestrian trail and whitewater rafting adventures.

Year-Round Camping

- 34 electrical sites with water (water shut off in winter)
- 25 primitive sites with drinking water and restrooms nearby**
- Four group RV/tent camping areas**
- Picnic table and fire ring at all sites
- Paved parking at electrical sites
- Flush toilets and hot showers**
- ** Closed in winter.

Camping Rates

Rates are subject to change. You can get up-to-date information by calling 1-800-551-6949 or visiting www.oregonstateparks.org.

Discovery Season

From October 1–April 30, camping in an Oregon state park costs less. At Deschutes River, you can get \$4 off per night on summer rates for electric hookup sites.

Cast a Line

The Deschutes River's fame as a fly-fishing spot among trout anglers is matched by its reputation as a top steelhead river. The last two miles of the river are reserved for bank fishing only. Remember to observe the strict no-bait requirement and carefully follow all fishing regulations.

The Heritage Landing boat ramp is across the river from the campground.

Need to cancel your reservation? Follow these guidelines: If your reservation is for today or tomorrow, call 541-739-2322. Otherwise, call Reservations Northwest at 1-800-452-5687.

Experience a Whitewater Thrill

Three whitewater rapids known as Washout, Rattlesnake and Moody test rafters and boaters on the lower 25 miles of the Deschutes. A Deschutes River Boater Pass is required for every individual who is on the Deschutes River at any time with a floating device (including float tubes). You can purchase a pass online at www.boaterpass.com.

Pick Your Hike

The park has three trails reserved just for hikers.

The Blackberry Trail runs for two miles along flat terrain at the river's edge. It is paralleled by the Riverview Trail, a twomile route along a terrace above the river. Together, the two trails form a four-mile loop.

The third trail—Ferry Springs Trail—forms a scenic loop toward the canyon rim with views of the surrounding hills and the river.

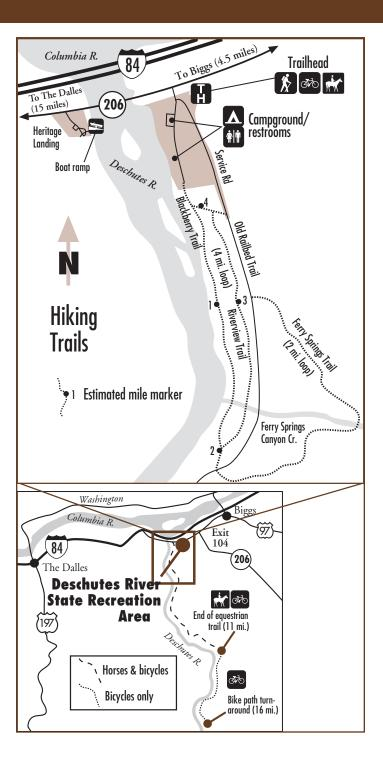
Please note: Bicycles are not allowed on hiking trails.

Ride a Bike...

Enjoy a 32-mile round-trip bicycling experience by following the Old Railbed Trail 16 miles up the canyon and back. Camping is allowed along the trail, but strict regulations are enforced. The trail is an easy, flat grade, but mountain bikes are recommended due to the dirt and gravel surface. Be prepared with a patch kit in case of a flat tire-it's a long walk back. Also, make sure to take plenty of water; summer temperatures can rise to 110 degrees.

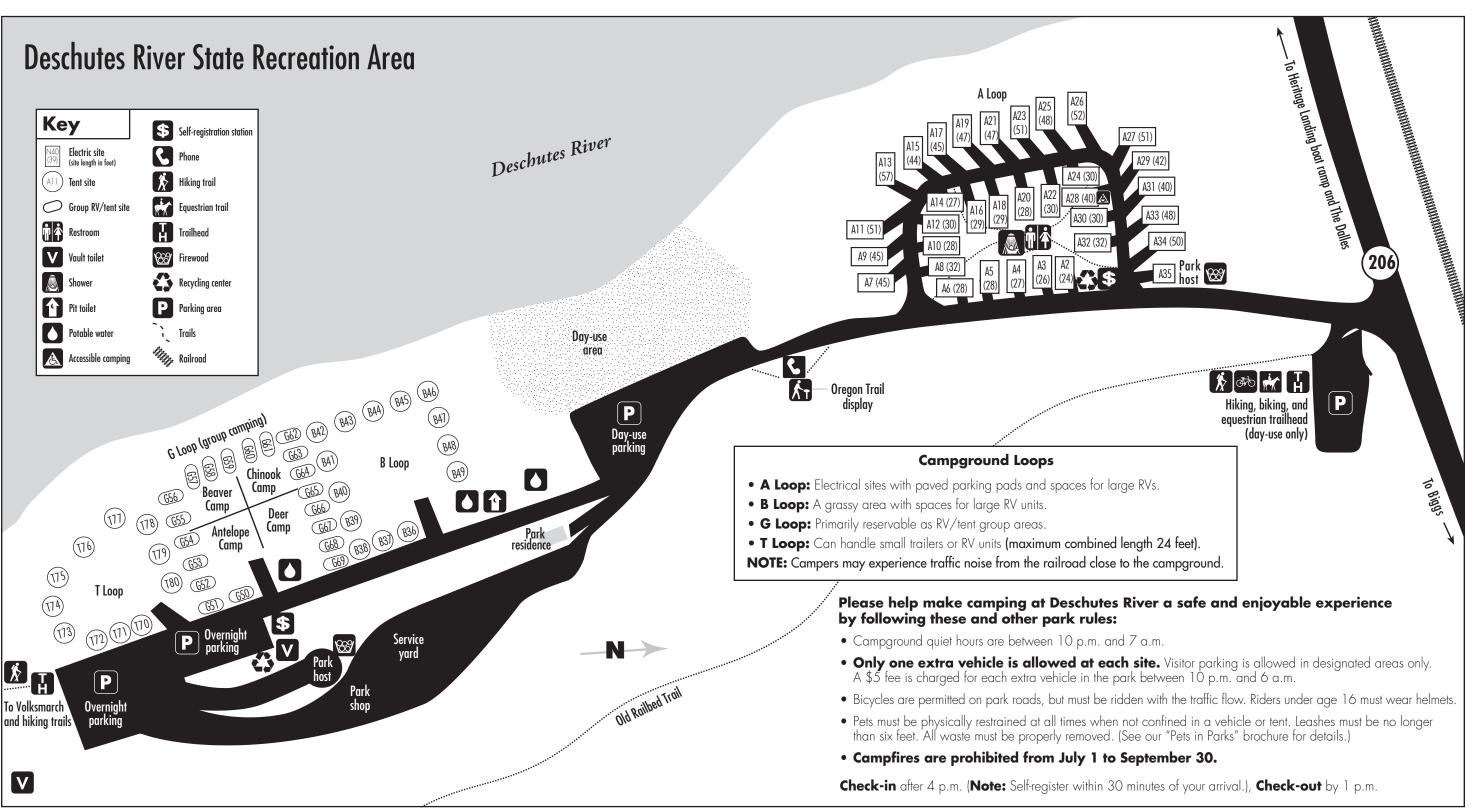
....Or a Horse

From March 1 through June 30, you can ride on the 22-mile (round trip) horse trail with a reservation. The trail follows the same **Old Railbed Trail** route as the bicycle path, ending at Harris Canyon. Call Reservations Northwest at 1-800-452-5687 to reserve your trip. The trail is open from sunrise to sunset. No overnight camping is allowed.



Park Information: 1-800-551-6949

www.oregonstateparks.org



All rates & information subject to change without notice. This publication is available in alternative formats upon request. Write to OPRD, 725 Summer St. NE, Suite C, Salem, OR 97301. You may also call 1-800-735-2900 (Oregon Relay for the hearing impaired).