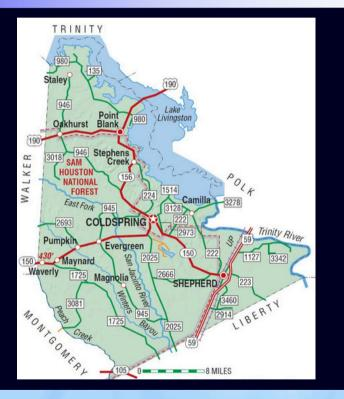
#### Khushatta Hills Ranch

### What To Do In The Coldspring, Texas area?



An eBook by Ingrid Phlegm Purvis



## KHUSHATTA HILLS RANCH CAMP

#### GLAMPING



#### 78 DONAHUE ROAD COLDSPRING, TEXAS 77331 contact us atkhushattahillsranchcorp@gmail.com 817-991-8464

# Things To Do in The Area

On behalf of the entire team at Khushatta Hills Ranch Camp, we warmly welcome you to our glamping paradise! We are thrilled to have you experience glamping at Khushatta Hills and hope you have a truly unforgettable stay.

Your unique glamping tent awaits, offering a blend of modern comfort and the beauty of nature. We've added a few special touches to make your stay extra comfortable, and encourage you to make yourself at home.

Whether you're here for a relaxing getaway or a thrilling adventure, enjoy the stunning natural surroundings, embark on exciting hikes, or simply unwind under the stars.

We are always happy to help make your stay even more enjoyable. Please don't hesitate to ask if you have any questions or need anything at all. You can contact me on my cell at 817-991-8464 either call or text.

Wishing you a wonderful time at Khushatta Hills Ranch Camp!

Warmly,

Ingrid Purvis, Owner

#### **Check In/Check Out Instructions**

NOTE: Khushatta Hills Ranch Camp is eco-friendly. We encourage if you bring it in, take it out with you.

Where to take the trash?

• Each tent has a small trash can in it. Bring your trash to the big trash can in outside your tent or at the pavilion.

When you arrive, locate your tent and park there.

**Tent Locations:** 

- Alzade tent is the last one on the left when you enter the security gate.
- Mom Mollie's tent is in the middle, on the left side of the property.
- Aunt B's tent is the one on the right side of the property
- Aunt Luella is the AFRAME located on the right side of the property

**Community areas:** 

- Pavilion with electricity and water
- 2 restrooms
- 2 showers

What is in your tent?

- Electricity
- Queen sized beds, mini refrigerators, cooking and eating utensils, coffee pot, coffee cups, extra blankets, portable heaters, solar hanging lights, two fans.

#### Aunt B's tent:

• A queen-sized bed, battery-operated lights, two portable power packs, outdoor cooking station with charcoal/wood grill, fire pit area, hanging solar lights, table, cooking utensils, , and two fans.

I recommend bringing with you to Aunt B's tent:

- extra blankets
- eating utensils
- flahslight

#### <u>San Jacinto County: A Historical</u> <u>Gem of Texas</u>

Nestled in the heart of East Texas lies San Jacinto County, a land steeped in history and natural beauty. Its story is woven from the threads of Native American settlements, the fight for Texan independence, and the rise of a vibrant community.

#### **Early Inhabitants:**

Long before European arrival, Native American tribes, such as the Patari and Atakapa, called this land home. Their presence is still felt through archaeological discoveries and the enduring names of local landmarks like the San Jacinto River.

#### **Echoes of Revolution:**

In 1836, the Battle of San Jacinto, a pivotal moment in the Texas Revolution, occurred just outside the county's current boundaries. This decisive victory secured Texan independence from Mexico, forever etching its name in the county's identity.

#### Formation and Growth:

In 1870, San Jacinto County was formally established from portions of surrounding counties. Initially, the economy relied heavily on agriculture, particularly timber and cotton. The Gibbs brothers, prominent figures in the lumber industry, arrived in the late 19th century, leaving their mark on the county's development.

#### A County of Natural Splendor:

San Jacinto County is not only rich in history but also blessed with natural beauty. The San Jacinto River winds through the county, offering opportunities for fishing, boating, and wildlife observation. Lush forests and rolling hills provide a peaceful escape for visitors and residents alike.

#### A Vibrant Community:

Today, San Jacinto County boasts a welcoming and diverse community. The towns of Coldspring, Shepherd, and Point Blank offer a unique blend of small-town charm and modern amenities. Residents enjoy a slower pace of life while still having access to essential services and cultural opportunities.

#### A Future Filled with Promise:

As San Jacinto County looks towards the future, it does so with a deep appreciation for its past. The county continues to grow and evolve, while preserving its rich heritage and natural beauty. Its spirit of resilience, innovation, and community ensures a bright future for generations to come.

#### History of Coldspring, Texas

Nestled amidst the rolling hills of East Texas lies the charming town of Coldspring, a place where history whispers in the rustling leaves and echoes in the laughter of children. Its journey, spanning over a century and a half, is a testament to the resilience and spirit of its people.

#### **Early Beginnings:**

According to local legend, the town's name originated from the refreshing spring discovered by Joseph Graves in the mid-1840s. This natural wonder attracted settlers seeking a new life in the wilds of Texas. Initially known as "Coonskin," the settlement grew steadily, establishing its first post office in 1847.

#### The County Seat Takes Root:

In 1870, Coldspring's destiny shifted when it was chosen as the county seat of the newly formed San Jacinto County. This designation spurred rapid growth, attracting businesses and families drawn to the town's burgeoning economy. Public buildings, such as the courthouse and jail, were constructed, solidifying Coldspring's role as the heart of the county.

#### **Local Emergency Contacts**

Dial 911: for police, fire, or ambulance.

**Specific Emergencies:** 

- San Jacinto County Sheriff's Office: (936) 653-4361
- San Jacinto County Emergency Management: (936) 653-3395
- Coldspring Fire Department: (936) 653-2842

Texas Department of Public Safety (DPS): (936) 653-5634

Animal Control: (936) 653-8044

Lone Star Legal Aid: (936) 569-4949

## **Places to Eat**





The Paradise Grille:

This restaurant has a rating of 4.4 stars on Google Maps and is located at 15220 TX-150, Coldspring, TX 77331. The Paradise Grille is open from 6:00 AM to 9:00 PM Monday through Thursday, and from 6:00 AM to 3:00 PM on Sunday.



#### The Mason Jar Bar & Grill:

This restaurant has a rating of 4.5 stars on Google Maps and is located at 35 FM 1514, Coldspring, TX 77331. The Mason Jar Bar & Grill is open from 11:00 AM to 3:00 PM Monday and Tuesday, 11:00 AM to 9:00 PM Wednesday and Thursday, and is closed on Saturday and Sunday.



#### <u>The Hop:</u>

This restaurant has a rating of 4.1 stars on Google Maps and is located at 14801 TX-150, Coldspring, TX 77331. The Hop is open from 10:30 AM to 9:00 PM Monday through Sunday.



#### <u>El Taquito:</u>

This restaurant has a rating of 4 stars on Google Maps and is located at 90 Patrick St, Coldspring, TX 77331. El Taquito is open from 11:00 AM to 9:00 PM Monday through Thursday, 11:00 AM to 10:00 PM Friday and Saturday, and 11:00 AM to 9:00 PM on Sunday.



#### Taco Express:

This restaurant has a rating of 4.4 stars on Google Maps and is located at 70 TX-150, Coldspring, TX 77331. Taco Express is open from 7:00 AM to 8:00 PM Monday through Thursday, 7:00 AM to 8:00 PM Friday, and is closed on Saturday and Sunday.



#### <u>Subway:</u> <u>Address</u>: 14901 TX-150 Suite A, Coldspring, TX 77331 Phone: <u>(936) 653-8610</u>

# WINE AND BEER



#### Frank's Liquor Store 13550 TX-150, Coldspring, TX 77331

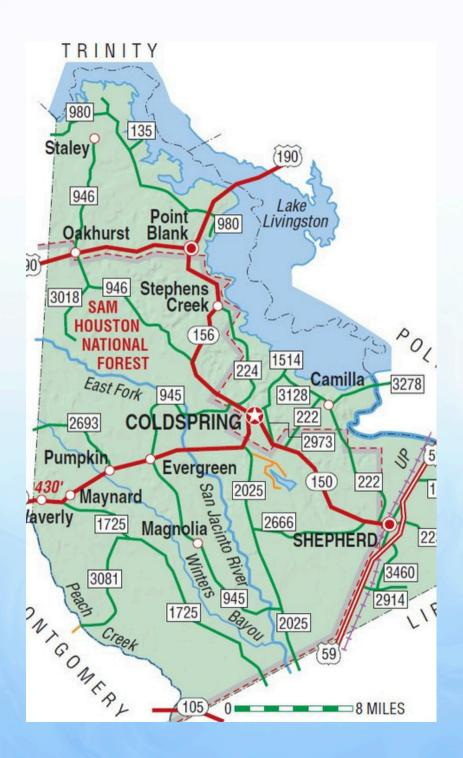



#### ZIPP'S Liquor Store 14901 TX-150, Coldspring, TX 77331

# Things To Do

11260

in fa





#### The Old Jail Museum is a key tourist attraction for San Jacinto County located at 200 Slade Street, Coldspring, Texas 77331

Hiking - Hiking is a popular way to enjoy the forest and its beauty. The 128-mile Lone Star Hiking Trail, a portion of which has gained National Recreation Trail status, winds through the Sam Houston National Forest.

Double Lake Recreation Area is located on the east side of the Sam Houston near Coldspring, Texas, surrounding a 24-acre lake and includes whispering pines and hardwoods one mile south on FM-2025.

The entire Sam Houston National Forest is designated as a wildlife management area through a cooperative agreement between the Texas Parks and Wildlife Department and the U.S. Forest Service. This special designation provides benefits to those who use the Sam Houston National Forest, including hunters, and to the wildlife that live or forage there. Extra fees paid by hunters who use wildlife management areas are collected by the Texas Parks and Wildlife Department and are returned to the Forest Service for use in those areas.

# 

on FM 2025

located

Trail

# HIKER TRAIL

Closed to wheeled vehicles, horses, and pack stock.

# ← TO TARKINGTON NORTH RAILHEAD, LSHT @ FM 2666, NEAR PARKING LOT #13-8.4 MILES TO WINTERS BAYOU SOUTH TRAILHEAD LSHT@FM 1725/PARKING LOT #15 SHT SOUTHEAST TERMINUS-5.6 MILES TO FM 945 CROSSING. NO PARKING SPACE-2.3 MILES

## Lone Star Hiking Trail TRAILHEAD 14

## SAM HOUSTON National Forest



# Lone Star Hiking Trail TRAILHEAD 11

## SAM HOUSTON National Forest

#### U.S. DEPARTMENT OF AGRICULTURE



## LAKE LIVINGSTON STATE PARK

Entrance Fees Adult : \$6 Daily Child 12 Years and Under: Free

At Lake Livingston State Park, you can swim, fish, boat, hike, bird, camp, picnic, mountain bike, geocache and study nature. We have activities for the whole family!

Shop our park store for souvenirs, drinks, snacks, ice, camping and fishing supplies, and much more. The park store is open Wednesday -Sunday (hours vary by season).