



This drawing is the property of FPCR Environment and Design Ltd and is issued on the condition it is not reproduced, retained or disclosed to any unauthorised person, either wholly or in part without written consent of FPCR Environment and Design Ltd. Ordnance Survey material - Crown Copyright. All rights reserved. Licence Number: 100019980 (Centremapslive.

Printing note: To give the correct viewing distance the sheet should be printed at a scale of 1:1 on A1 at A1 width. To be viewed at comfortable arms length.



Hargreaves (UK) Services Ltd Coney Moor Quarry, Methley drawing title
EXISTING VIEW

PIM / GH 22 April 2024

figure 1





This drawing is the property of FPCR Environment and Design Ltd and is issued on the condition it is not reproduced, retained or disclosed to any unauthorised person, either wholly or in part without written consent of FPCR Environment and Design Ltd. Ordnance Survey material - Crown Copyright. All rights reserved. Licence Number: 100019980 (Centremapslive.

Printing note: To give the correct viewing distance the sheet should be printed at a scale of 1:1 on A1 at A1 width. To be viewed at comfortable arms length.



Hargreaves (UK) Services Ltd Coney Moor Quarry, drawing title
PHOTOMONTAGE - PHASE 1

PIM / GH 22 April 2024





This drawing is the property of FPCR Environment and Design Ltd and is issued on the condition it is not reproduced, retained or disclosed to any unauthorised person, either wholly or in part without written consent of FPCR Environment and Design Ltd. Ordnance Survey material - Crown Copyright. All rights reserved. Licence Number: 100019980 (Centremapslive.

Printing note: To give the correct viewing distance the sheet should be printed at a scale of 1:1 on A1 at A1 width. To be viewed at comfortable arms length.



Hargreaves (UK) Services Ltd Coney Moor Quarry, Methley drawing title
PHOTOMONTAGE - PHASE 2

PIM / GH 22 April 2024





This drawing is the property of FPCR Environment and Design Ltd and is issued on the condition it is not reproduced, retained or disclosed to any unauthorised person, either wholly or in part without written consent of FPCR Environment and Design Ltd. Ordnance Survey material - Crown Copyright. All rights reserved. Licence Number: 100019980 (Centremapslive.

Printing note: To give the correct viewing distance the sheet should be printed at a scale of 1:1 on A1 at A1 width. To be viewed at comfortable arms length.



Hargreaves (UK) Services Ltd Coney Moor Quarry, Methley drawing title
PHOTOMONTAGE - PHASE 3

PIM / GH 22 April 2024

Figure 4





This drawing is the property of FPCR Environment and Design Ltd and is issued on the condition it is not reproduced, retained or disclosed to any unauthorised person, either wholly or in part without written consent of FPCR Environment and Design Ltd. Ordnance Survey material - Crown Copyright. All rights reserved. Licence Number: 100019980 (Centremapslive.

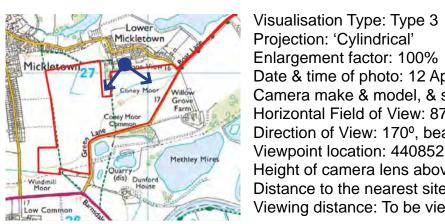
Printing note: To give the correct viewing distance the sheet should be printed at a scale of 1:1 on A1 at A1 width. To be viewed at comfortable arms length.



Hargreaves (UK) Services Ltd Coney Moor Quarry, Methley drawing title
PHOTOMONTAGE - PHASE 4

PIM / GH 22 April 2024





This drawing is the property of FPCR Environment and Design Ltd and is issued on the condition it is not reproduced, retained or disclosed to any unauthorised person, either wholly or in part without written consent of FPCR Environment and Design Ltd. Ordnance Survey material - Crown Copyright. All rights reserved. Licence Number: 100019980 (Centremapslive.

Printing note: To give the correct viewing distance the sheet should be printed at a scale of 1:1 on A1 at A1 width. To be viewed at comfortable arms length.



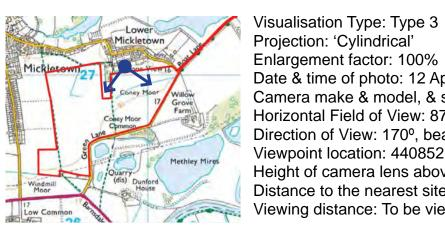
Hargreaves (UK) Services Ltd
Coney Moor Quarry,
Methley

drawing title
PHOTOMONTAGE - RESTORATION
PHASE - YEAR 0
VIEWPOINT 1B
drawn issue date

PIM / GH 22 April 2024

Figure 6





This drawing is the property of FPCR Environment and Design Ltd and is issued on the condition it is not reproduced, retained or disclosed to any unauthorised person, either wholly or in part without written consent of FPCR Environment and Design Ltd. Ordnance Survey material - Crown Copyright. All rights reserved. Licence Number: 100019980 (Centremapslive.

Printing note: To give the correct viewing distance the sheet should be printed at a scale of 1:1 on A1 at A1 width. To be viewed at comfortable arms length.

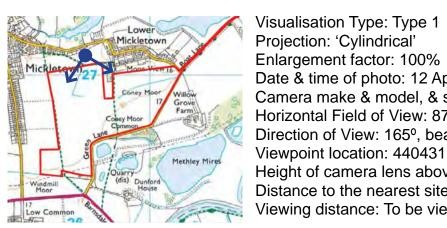


Hargreaves (UK) Services Ltd
Coney Moor Quarry,
Methley

drawing title
PHOTOMONTAGE - RESTORATION
PHASE - YEAR 15
VIEWPOINT 1B
drawn issue date

PIM / GH 22 April 2024





This drawing is the property of FPCR Environment and Design Ltd and is issued on the condition it is not reproduced, retained or disclosed to any unauthorised person, either wholly or in part without written consent of FPCR Environment and Design Ltd. Ordnance Survey material - Crown Copyright. All rights reserved. Licence Number: 100019980 (Centremapslive.

Printing note: To give the correct viewing distance the sheet should be printed at a scale of 1:1 on A1 at A1 width. To be viewed at comfortable arms length.



Hargreaves (UK) Services Ltd Coney Moor Quarry, Methley drawing title
EXISTING VIEW

PIM / GH 22 April 2024

Figure 8





This drawing is the property of FPCR Environment and Design Ltd and is issued on the condition it is not reproduced, retained or disclosed to any unauthorised person, either wholly or in part without written consent of FPCR Environment and Design Ltd. Ordnance Survey material - Crown Copyright. All rights reserved. Licence Number: 100019980 (Centremapslive.

Printing note: To give the correct viewing distance the sheet should be printed at a scale of 1:1 on A1 at A1 width. To be viewed at comfortable arms length.



Hargreaves (UK) Services Ltd Coney Moor Quarry, Methley drawing title
PHOTOMONTAGE - PHASE 1

PIM / GH 22 April 2024





This drawing is the property of FPCR Environment and Design Ltd and is issued on the condition it is not reproduced, retained or disclosed to any unauthorised person, either wholly or in part without written consent of FPCR Environment and Design Ltd. Ordnance Survey material - Crown Copyright. All rights reserved. Licence Number: 100019980 (Centremapslive.

Printing note: To give the correct viewing distance the sheet should be printed at a scale of 1:1 on A1 at A1 width. To be viewed at comfortable arms length.



Hargreaves (UK) Services Ltd Coney Moor Quarry, Methley drawing title
PHOTOMONTAGE - PHASE 2

PIM / GH 22 April 2024





This drawing is the property of FPCR Environment and Design Ltd and is issued on the condition it is not reproduced, retained or disclosed to any unauthorised person, either wholly or in part without written consent of FPCR Environment and Design Ltd. Ordnance Survey material - Crown Copyright. All rights reserved. Licence Number: 100019980 (Centremapslive.

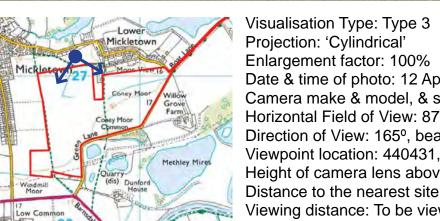
Printing note: To give the correct viewing distance the sheet should be printed at a scale of 1:1 on A1 at A1 width. To be viewed at comfortable arms length.



Hargreaves (UK) Services Ltd Coney Moor Quarry, Methley drawing title
PHOTOMONTAGE - PHASE 3

PIM / GH 22 April 2024





This drawing is the property of FPCR Environment and Design Ltd and is issued on the condition it is not reproduced, retained or disclosed to any unauthorised person, either wholly or in part without written consent of FPCR Environment and Design Ltd. Ordnance Survey material - Crown Copyright. All rights reserved. Licence Number: 100019980 (Centremapslive.

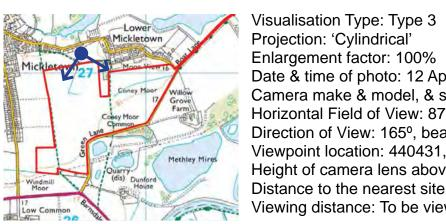
Printing note: To give the correct viewing distance the sheet should be printed at a scale of 1:1 on A1 at A1 width. To be viewed at comfortable arms length.



Hargreaves (UK) Services Ltd Coney Moor Quarry, Methley drawing title
PHOTOMONTAGE - PHASE 4

PIM / GH 22 April 2024 drawing / figure number Figure 12





This drawing is the property of FPCR Environment and Design Ltd and is issued on the condition it is not reproduced, retained or disclosed to any unauthorised person, either wholly or in part without written consent of FPCR Environment and Design Ltd. Ordnance Survey material - Crown Copyright. All rights reserved. Licence Number: 100019980 (Centremapslive.

Printing note: To give the correct viewing distance the sheet should be printed at a scale of 1:1 on A1 at A1 width. To be viewed at comfortable arms length.

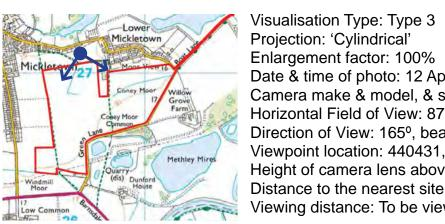
fpcr PHA VIEV drawing PIM

Hargreaves (UK) Services Ltd
Coney Moor Quarry,
Methley

drawing title
PHOTOMONTAGE - RESTORATION
PHASE - YEAR 0
VIEWPOINT 2B
drawn issue date

PIM / GH 22 April 2024





This drawing is the property of FPCR Environment and Design Ltd and is issued on the condition it is not reproduced, retained or disclosed to any unauthorised person, either wholly or in part without written consent of FPCR Environment and Design Ltd. Ordnance Survey material - Crown Copyright. All rights reserved. Licence Number: 100019980 (Centremapslive.

Printing note: To give the correct viewing distance the sheet should be printed at a scale of 1:1 on A1 at A1 width. To be viewed at comfortable arms length.

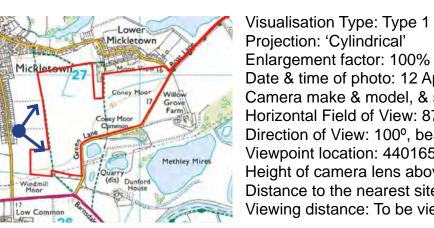


Hargreaves (UK) Services Ltd
Coney Moor Quarry,
Methley

drawing title
PHOTOMONTAGE - RESTORATION
PHASE - YEAR 15
VIEWPOINT 2B
drawn issue date

PIM / GH 22 April 2024





This drawing is the property of FPCR Environment and Design Ltd and is issued on the condition it is not reproduced, retained or disclosed to any unauthorised person, either wholly or in part without written consent of FPCR Environment and Design Ltd. Ordnance Survey material - Crown Copyright. All rights reserved. Licence Number: 100019980 (Centremapslive.

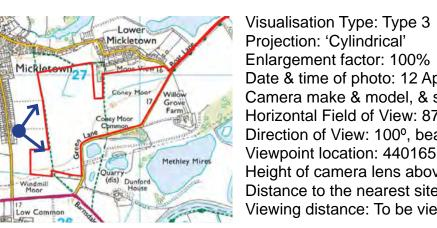
Printing note: To give the correct viewing distance the sheet should be printed at a scale of 1:1 on A1 at A1 width. To be viewed at comfortable arms length.



Hargreaves (UK) Services Ltd
Project
Coney Moor Quarry,
Methley
drawing title
EXISTING VIEW

rawn issue date
PIM / GH 22 April 2024





This drawing is the property of FPCR Environment and Design Ltd and is issued on the condition it is not reproduced, retained or disclosed to any unauthorised person, either wholly or in part without written consent of FPCR Environment and Design Ltd. Ordnance Survey material - Crown Copyright. All rights reserved. Licence Number: 100019980 (Centremapslive.

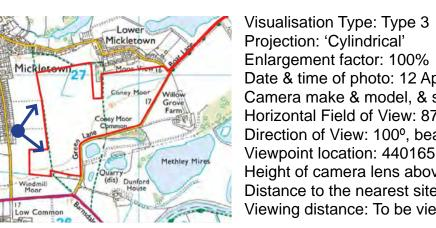
Printing note: To give the correct viewing distance the sheet should be printed at a scale of 1:1 on A1 at A1 width. To be viewed at comfortable arms length.



Hargreaves (UK) Services Ltd Coney Moor Quarry, Methley drawing title
PHOTOMONTAGE - PHASE 1

PIM / GH 22 April 2024





This drawing is the property of FPCR Environment and Design Ltd and is issued on the condition it is not reproduced, retained or disclosed to any unauthorised person, either wholly or in part without written consent of FPCR Environment and Design Ltd. Ordnance Survey material - Crown Copyright. All rights reserved. Licence Number: 100019980 (Centremapslive.

Printing note: To give the correct viewing distance the sheet should be printed at a scale of 1:1 on A1 at A1 width. To be viewed at comfortable arms length.



Hargreaves (UK) Services Ltd Coney Moor Quarry, Methley drawing title
PHOTOMONTAGE - PHASE 2

PIM / GH 22 April 2024





Visualisation Type: Type 3

This drawing is the property of FPCR Environment and Design Ltd and is issued on the condition it is not reproduced, retained or disclosed to any unauthorised person, either wholly or in part without written consent of FPCR Environment and Design Ltd. Ordnance Survey material - Crown Copyright. All rights reserved. Licence Number: 100019980 (Centremapslive.

Printing note: To give the correct viewing distance the sheet should be printed at a scale of 1:1 on A1 at A1 width. To be viewed at comfortable arms length.

Hargreaves (UK) Services Ltd

Coney Moor Quarry,
Methley

drawing title
PHOTOMONTAGE - PHASE 3
VIEWPOINT 3B

drawn issue date
PIM / GH 22 April 2024
drawing / figure number rev
Figure 18 -





Visualisation Type: Type 3

This drawing is the property of FPCR Environment and Design Ltd and is issued on the condition it is not reproduced, retained or disclosed to any unauthorised person, either wholly or in part without written consent of FPCR Environment and Design Ltd. Ordnance Survey material - Crown Copyright. All rights reserved. Licence Number: 100019980 (Centremapslive.

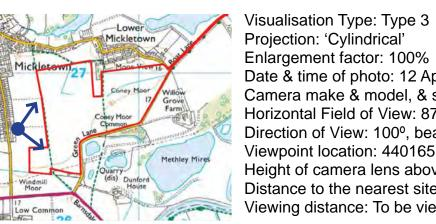
Printing note: To give the correct viewing distance the sheet should be printed at a scale of 1:1 on A1 at A1 width. To be viewed at comfortable arms length.



Hargreaves (UK) Services Ltd Coney Moor Quarry, Methley drawing title
PHOTOMONTAGE - PHASE 4

PIM / GH 22 April 2024





This drawing is the property of FPCR Environment and Design Ltd and is issued on the condition it is not reproduced, retained or disclosed to any unauthorised person, either wholly or in part without written consent of FPCR Environment and Design Ltd. Ordnance Survey material - Crown Copyright. All rights reserved. Licence Number: 100019980 (Centremapslive.

Printing note: To give the correct viewing distance the sheet should be printed at a scale of 1:1 on A1 at A1 width. To be viewed at comfortable arms length.

Hai project Col Me drawing PHO VIE' drawn PIM

Hargreaves (UK) Services Ltd
Coney Moor Quarry,
Methley

drawing title
PHOTOMONTAGE - RESTORATON
PHASE - YEAR 0
VIEWPOINT 3B
drawn issue date

PIM / GH 22 April 2024





Visualisation Type: Type 3

This drawing is the property of FPCR Environment and Design Ltd and is issued on the condition it is not reproduced, retained or disclosed to any unauthorised person, either wholly or in part without written consent of FPCR Environment and Design Ltd. Ordnance Survey material - Crown Copyright. All rights reserved. Licence Number: 100019980 (Centremapslive.

Printing note: To give the correct viewing distance the sheet should be printed at a scale of 1:1 on A1 at A1 width. To be viewed at comfortable arms length.



Hargreaves (UK) Services Ltd
Coney Moor Quarry,
Methley

drawing title
PHOTOMONTAGE - RESTORATON
PHASE - YEAR 15
VIEWPOINT 3B
drawn issue date

PIM / GH 22 April 2024